# A5.aa Pontic infralittoral sands and muddy sands with stable aggregations of perennial unattached macroalgae

## Summary

The habitat is only present in territorial waters of Ukraine in sheltered areas in infralittoral sands and muddy sands. It is most easily identified and defined by the presence of unattached forms of macroalgae, in particular the ball-like form of the red alga *Phyllophora crispa* var. *sphaerica*. From the 1970s, the most significant pressure was eutrophication which probably caused the greatest reductions in quantity and quality. After peaking in the 1980s, eutrophication has since reduced due to tighter controls on pollution in the catchment of the Danube and other rivers which enter the north-west Black Sea as well as industrial decline after the dissolution of the Soviet Union. Historically the habitat also experienced pressure from harvesting *Phylophorra crispa* for agar, which was prohibited in 1996. Currently the harvesting of the *Phylophorra crispa* is prohibited throughout the Black Sea.

## **Synthesis**

The habitat is not present in the EU. Therefore it has been classified as 'Not Assessed' for this region.

In the EU28+ the habitat has been assessed as Endangered under Criteria B1c and B2c due to its restricted distribution along the Ukrainian coast. Despite its restricted distribution the quality and quantity of this habitat has remained relatively stable over the last 50 years, and is expected to remain stable or increase in the near future.

Overall Category & Criteria								
EU 2	8	EU 2	8+					
Red List Category	Red List Criteria	Red List Category	Red List Criteria					
N/A - Endangered B1c, B2c								


## Sub-habitat types that may require further examination

#### None


## Habitat Type

## Code and name

A5.aa Pontic infralittoral sands and muddy sands with stable aggregations of perennial unattached macroalgae



Small Phyllophora Field in Karkinitsky Gulf (2011). (© T. Hetman)



Unattached Phyllophora aggregation near Cape Evpatoriysky (2013) (© T. Hetman)

## Habitat description

This habitat occurs in infralittoral sands and muddy sands. It is most easily identified and defined by the presence of unattached forms of macroalgae, in particular the ball-like form of the red alga *Phyllophora crispa* var. *sphaerica*. The classic example of this habitat is the Small Phyllophora field (SPF) National Botanical Reserve, which lies in shallow water (less than 16 m) on sand with shells in Karkinitsky Bay, Ukraine and occupies some 300-400 km2. Smaller *Phyllophora* aggregations occur in shallow water (mostly 3-5 m) in Yagorlytsky, Dzharylgachsky, Tendrovsky and Yarylgachsky Bays, and near Cape Evpatoriysky. Between 1938 and 1994, a shift in communities was observed in the SPF: the *Phyllophora* – oyster *Ostrea edulis* community was replaced by *Mytilus galloprovincialis* – *Phyllophora*, and the dominant species changed. From the 1970s, the most significant pressure was eutrophication which probably caused the greatest reductions in quantity and quality. After peaking in the 1980s, eutrophication has since reduced due to tighter controls on pollution in the catchment of the Danube and other rivers which enter the northwest Black Sea as well as industrial decline after the dissolution of the Soviet Union.

#### Indicators of quality:

Several elements of the "quality" of *Phyllophora* beds have been studied, including time series data comparing 3 patches of the SPF with regard to depth of occurrence, thickness of seaweed layers, biomass, and area covered, as well as the species composition of the benthic community.

#### Characteristic species:

Macrophyte species diversity is not high, comprising about 20 species, chiefly *Zostera noltii* and *P. crispa*. The *Phyllophora* beds support a specialized fauna of more than 110 species of invertebrates and 47 species of fish that use the alga for breeding, food and shelter (many even having a reddish colouration). The main groups of macrozoobenthos recorded from the SPF in 2000 in terms of number of species, abundance and biomass were molluscs, polychaetes and crustaceans, with the most common species (with occurrence >60%) being: *Mytilaster linneatus, Bittium reticulatum, Harmothoe reticulata, Nereis zonata,* and *Synisoma capito*.

## Classification

This habitat may be equivalent to, or broader than, or narrower than the habitats or ecosystems in the following typologies.

EUNIS (v1405):

Level 4. A sub-habitat of 'Shallow infralittoral sand' (A5.2).

Annex 1:

1110 Sandbanks slightly covered all the time

1160 Large shallow inlets and bays

MAES:

Marine - Marine inlets and transitional waters

Marine - Coastal

MSFD:

Shallow sublittoral coarse sediment

EUSeaMap:

Shallow coarse or mixed sediments

IUCN:

9.4 Subtidal sandy

## Does the habitat type present an outstanding example of typical characteristics of one or more biogeographic regions?

Yes

<u>Regions</u> Black

**Justification** 

The habitat only occurs in a few locations in the Black Sea. It fulfils an important ecological role. In terms of biomass, primary production and species associations it is one of the most ecologically rich habitats in the Black Sea. Additionally, the spherical unattatched *Phyllophora crispa* is unique to this habitat.

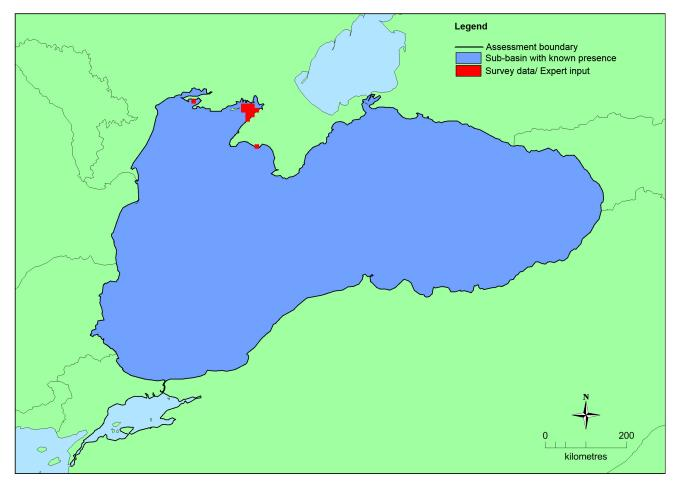
## **Geographic occurrence and trends**

Region	Present or Presence Uncertain	Current area of habitat	Recent trend in quantity (last 50 yrs)	Recent trend in quality (last 50 yrs)
Black Sea	Black Sea: Present	~400 Km <sup>2</sup>	Stable	Stable

## Extent of Occurrence, Area of Occupancy and habitat area

EXterne	of occurrence,		apaney ana i	
	Extent of Occurrence (EOO)	Area of Occupancy (AOO)	Current estimated Total Area	Comment
EU 28	0 Km <sup>2</sup>	0	0 Km²	This habitat is only present along the coast of Ukraine therefore it does not occur in the EU 28
EU 28+	8,674 Km²	12	~400 Km <sup>2</sup>	The current area of the habitat is approximately 400km <sup>2</sup> . Due to fragmentation and difficulties in accurately estimating all patches this figure should be treated with caution.

## **Distribution map**



This map has been generated based on expert opinion. The map has been used to calculate AOO and EOO. The map should be treated with caution as it does not necessarily reflect the full distribution of the habitat.

## How much of the current distribution of the habitat type lies within the EU 28?

0%. The habitat is only present in the territorial waters of Ukraine and Crimea

## **Trends in quantity**

In the historic period the habitat quantity is believed to have been stable based on expert opinion of the pressures and threats present during this period. No quantitative data are available to support this opinion. The largest area of the habitat is in Karkinitsky Bay, where it is commonly known as the Small *Phyllophora* Field (SPF) and is considered to have existed since at least 1908.

The most detailed quantitative data on habitat extent in the recent past (1965 to present day) deals specifically with the SPF. In 1965 it consisted of three distinct patches: (a) the inner bay east of Bakalsky bank (total area 165km<sup>2</sup>); (b) beside and west of Bakalsky spit (approximately 99 km<sup>2</sup>); and (c) to the north of Kamenniy Cape. Surveys conducted in 1986 recorded a decrease in extent. In Patch B the area had decreased by approx. 65%. In Patch C only small and fragmented aggregations were found. By 1994 *Phyllophora* was only present in Patch A .

In 2008 the SPF consisted of two distinct areas: a small area west of Bakalsky spit and a larger area east of Bakalsky spit, equating equate to Patches B and C of 1965.. In 2008, the total area of the SPF was estimated at about 350 km<sup>2</sup>, comparable to the area in the 1970s before the eutrophication period.

Other areas where the habitat is known to occur are: Cape Evpatoriysky, Yarylgachskaya Bay, Yagorlitsky Bay, Tendrovsky Bay and Dzharylgachsky Bay.

An area covering 30 km<sup>2</sup> was first discovered at Evpatoriysky Cape in 1965. The current area is unknown

but algal communities in the area are generally in good condition. This is a potential proxy indicator for the condition of this habitat. An area covering 28 km<sup>2</sup> was also discovered at Yarylgachskaya Bay in 1965. In 2008 *Phyllophora* was only found at 2 out of 11 stations surveyed, with a total area estimated at 5 – 6 km<sup>2</sup>.

No area estimates are available for Yagorlitsky Bay, Tendrovsky Bay or Dzharylgachsky Bay. However the habitat is no longer known to occur at Tendrovsky Bay or Dzharylgachsky Bay. In the future the habitat is expected to continue showing signs of recovery providing the current conditions remain stable.

Average current trend in quantity (extent)

EU 28: -

EU 28+: Stable

• Does the habitat type have a small natural range following regression?

Yes

Justification

The EOO is <50,000 km<sup>2</sup>. The habitat has undergone an important decline in the last 50 years (particularly between 1965 and 1986). However, since 1986 a recovery has occurred in the largest locality (the SPF) and its extent is now believed to be equal to pre-1970s levels. In other localities (e.g. Tendrovsky Bay and Dzharylgachsky Bay) the habitat declined within the last 50 years and is no longer present.

• Does the habitat have a small natural range by reason of its intrinsically restricted area? Yes

Justification

The habitat can only occur in sheltered, low energy environments (e.g. bays). The key characteristic of the habitat is the unattached, spherical *Phyllophora crispa sphaerica*. High energy environments prevent aggregations of the species from forming.

## Trends in quality

In the historic period (pre-1965) there are no quantitative data on habitat quality. However the quality is believed to have been stable, based on expert opinion of the known pressures and threats present during the period.

Quantitative data are available for quality trends in the recent past (1965 to present day) for the SPF and other localities. Between 1938 and 1994 a change in communities was observed in the SPF, where the *Phyllophora - Ostrea edulis* community was replaced by *Mytilus galloprovincialis – Phyllophora*. *Pilumnus hirtellus* and *Upogebia pusilla* also became less common during this period.

Changes in *Phyllophora* biomass have also been observed in the SPF. A significant decrease occurred between 1964 and 1986. In 1964 its biomass varied mostly from 85 to 5,000 g/m<sup>2</sup> and reached a maximum of 14,000 g/m<sup>2</sup>. In 1977 it had decreased on average by half to a range of 21 to 3,596 g/m<sup>2</sup> and in 1986 to a range of 14 to 1,984 g/m<sup>2</sup>. The most significant measured decline occurred at Kamenniy Cape (Patch C) where the biomass dropped from 4,200 to 25 g/m<sup>2</sup>. The decline in Patch B was comparable, dropping from 2,000g/m<sup>2</sup> in 1977 to 108 g/m<sup>2</sup> in 1986. However, in Patch A a different pattern took place: in 1965 the biomass was estimated at 326,500 tons; in 1994 the estimate was a similar 329,000 tons; but by 2008 the total biomass had grown to about 750,000 tons (around 2.1 kg/m<sup>2</sup>), indicating there had been significant recovery since the1980s.

At Cape Evpatoriysky the *Phyllophora* biomass recorded in 1964 was 2,500 g/m<sup>2</sup>; in 2013 it was 3,800- $6,800 \text{ g/m}^2$ . No data are available for the intervening years but it appears there has been an increase in quality.

At Yarylgachskaya Bay the *Phyllophora* biomass was recorded at 2,000 g/m<sup>2</sup> in 1964. In 1986, two stations recorded *Phyllophora* biomass as  $108 \text{ g/m}^2$ , while 9 other stations recorded no biomass. However, in 2008 a positive trend in species composition was observed indicating a possible recovery of the

Phyllophora community.

At Yagorlitsky Bay in the 1960s – 70s the *Phyllophora* cover and biomass was noted to be increasing, the latter reaching a maximum of 115,000 tons. However, in the 1980s a deterioration in the condition of the algal communities was recorded. No data are available after 1995.

In the future period the habitat quality is expected to remain stable providing the current environmental conditions are maintained.

• <u>Average current trend in quality</u> EU 28: -EU 28+: Stable

## **Pressures and threats**

Eutrophication as a result of nutrient enrichment (N, P and organic matter) is the most significant historic pressure on the habitat. Reduced light penetration due to eutrophication caused declines in extent and quality of the habitat. Since the 1990s this pressure has reduced due to tighter controls on pollution in the catchment of the Danube and other rivers which enter the north-west Black Sea. Whilst this pressure is now reduced, it remains a threat in the current and future periods, especially along coastal parts of non-EU countries which are not bound by legislation such as the Water Framework Directive or Marine Strategy Framework Directive.

Trawling is a current and future threat to the habitat. This causes habitat destruction by scraping away the benthic communities. The activity is at present unregulated in Ukraine.

Disturbance from gas exploration activities and offshore wind farm installations are a future threat to this habitat.

Siltation is a current and future threat to the habitat. The resettling of suspended sediment can cause smothering. This inhibits the growth of habitat forming species. Siltation is typically caused by dredging, trawling and other activities which disturbed bottom sediments.

Historically *Phyllophora crispa* was harvested for agar, which contributed to the declines in the past 50 years. However, extraction has been prohibited since 1996.

## List of pressures and threats

## Mining, extraction of materials and energy production

Exploration and extraction of oil or gas

#### Biological resource use other than agriculture & forestry

Fishing and harvesting aquatic resources Professional active fishing Hunting, fishing or collecting activities not referred to above

#### Pollution

Nutrient enrichment (N, P, organic matter)

#### **Natural System modifications**

Siltation rate changes, dumping, depositing of dredged deposits

## **Conservation and management**

The SPF is listed a protected area Harvesting Phyllophora crispa is prohibited Phylophorra crispa is listed in

the Ukraine and Black Sea Red Data Books.

## List of conservation and management needs

## Measures related to marine habitats

Other marine-related measures

## Measures related to spatial planning

Establish protected areas/sites Legal protection of habitats and species

## Measures related to special resouce use

Regulating/Managing exploitation of natural resources on sea

## **Conservation status**

Annex 1:

1110: MBLS U1

1170: MBLS U1

## When severely damaged, does the habitat retain the capacity to recover its typical character and functionality?

The habitat cannot recover through intervention. It can recover naturally providing pressures are relieved. The amount of time required depends on the availability of source populations. If the habitat has declined in extent but is still present at a locality then it can recover within decades. If it has collapsed and is no longer present at a locality the recovery may take longer. If source populations are not available recovery may not be possible.

## Effort required

20 years	
Naturally	

## **Red List Assessment**

## **Criterion A: Reduction in quantity**

Criterion A	Al	A2a	A2b	A3
EU 28	n/a %	n/a %	n/a %	n/a %
EU 28+	unknown %	unknown %	unknown %	unknown %

There is insufficient data on changes in quantity of this habitat to undertake an assessment using criterion A.

## Criterion B: Restricted geographic distribution

Criterion		B1				B3			
В	EOO	а	b	С	A00	а	b	С	CO
EU 28	n/a Km²	-	-	n/a	n/a	-	-	n/a	n/a
EU 28+	8,674 Km²	Unknown	Unknown	Yes	12	Unknown	Unknown	Yes	unknown

This habitat is only known to occur at very few locations along the coast of Ukraine and Crimea. Therefore due to this habitats restricted AOO and EOO this habitat has been assessed as Endangered using criteria B1c and B2c.

	C/D1		C/	D2	C/D3		
Criteria C/D	Extent affected	Relative severity	Extent affected	Relative severity	Extent affected	Relative severity	
EU 28	n/a %	n/a %	n/a %	n/a %	n/a %	n/a %	
EU 28+	>80 %	Slight %	unknown %	unknown %	unknown %	unknown %	

## Criterion C and D: Reduction in abiotic and/or biotic quality

	C	21	C	2	C3		
Criterion C	Extent affected	Relative severity	Extent Relative affected severity		Extent Relative affected severity		
EU 28	n/a %	n/a %	n/a %	n/a %	n/a %	n/a %	
EU 28+	unknown %	unknown %	unknown %	unknown %	unknown %	unknown %	

	D1		l	02	D3		
Criterion D	Extent affected	Relative severity	Extent affected	Relative severity	Extent affected	Relative severity	
EU 28	n/a %	n/a%	n/a % n/a%		n/a %	n/a%	
EU 28+	unknown %	unknown%	unknown %	unknown%	unknown %	unknown%	

As there has been a slight decline over alarge extent of the quality of this habtiat, it has been assessed as Vulnerable using criteria C/D1.

## Criterion E: Quantitative analysis to evaluate risk of habitat collapse

Criterion E	Probability of collapse
EU 28	n/a
EU 28+	unknown

There is no quantitative analysis available to estimate the probability of collapse of this habitat type.

## Overall assessment "Balance sheet" for EU 28 and EU 28+

	A1	A2a	A2b	A3	B1	B2	B3	C/D1	C/D2	C/D3	C1	C2	C3	D1	D2	D3	E
EU28	-	-	-	-	-	-	-	-	-	-	-	-	-	-	-	-	-
EU28+	DD	DD	DD	DD	EN	EN	DD	VU	DD	DD	DD	DD	DD	DD	DD	DD	DD

Overall Category & Criteria								
EU 2	8	EU 2	8+					
Red List Category	Red List Criteria	Red List Category	Red List Criteria					
N/A	-	Endangered	B1c, B2c					

## **Confidence in the assessment**

Medium (evenly split between quantitative data/literature and uncertain data sources and assured expert knowledge)

## Assessors

S. Beal, D. Micu

**Contributors** D. Micu, S. Beal, V. V. Alexandrov, D. Korolesova, N. A. Milchakova, N. V. Mironova,

**Reviewers** K. Fürhaupter

Date of assessment 15/07/2015

**Date of review** 17/04/2016

## References

Alexandrov B. G., Boltacheva N. A., Bushuyev S. G. et al. 2008. *Specification of the habitat "Small Phyllophora Field in Karkinitsky Gulf of the Black Sea*". Report of the EU prolect.

Aleksandrov, B. G., Boltacheva, N. A., Bushuyiv, S. G., Kolesnikova, E. A., Litvinenko N. M., Milchakova, N. A., Minicheva, G. G., Synegub, I. O., Terentyev A. S. 2009. *Establishment of Small Phyllophora Field Marine Protected Area, Ukraine*. In Goriup, P. (Ed) The Small Phyllophora Field in Karkinitsky Bay, Black Sea, Ukraine. Background Information for the Establishment of a Marine Protected Area Euroconsult/Report by EU project.

Borisenko, A. M. 1946. Quantitative accounting of benthic fauna of the Tendra Bay. Karadag 201.

Chernyakov, D. A. 1995. *Natural-aquatic landscape complexes of the Tendrovsky and Yagorlycky bays and monitoring of their state in Black Sea Biosphere Researves*. The dissertation on competition degree of candidate of geographical sciences.

Chernyakov, D. A. 2000. *General characteristics of benthos and state of benthos*. Dzharylgach Biodiversity: current status and way of preservation. 41-43.

Eremenko, T. I., Minicheva, G. G. 1992. Structural and functional characterisation of bottom vegetation in Yagorlytsky Bay. *Natural complexes of the Black Sea State Biosphere Researve*: 48-55.

Goriup, P. (Unpublished) *Preliminary Management Plan for the Small Phyllophora Field Marine Protected Area Karkinitsky Bay*. Prepared for EuropeAid/120117/C/SV/Multi; Contract No. 111779.

Kaminer, K. M. 1981. Phyllophora and Zostera in bays of north-western part of the Black Sea. *Commercial algae and their use. Proceedings of the All-Union Institute of Fisheries and Oceanography* 81-87.

Kalugina-Gutnik A. A. 1967. Qualitative composition and quantitative distribution of phytobenthos in Karkinitsky Gulf. *Bottom biocenoses and biology of benthic organisms of the Black Sea*. 28-51.

Kalugina-Gutnik, A. A., Kulikova, N. M. 1974. Bottom vegetation of the western coast of Crimea. *Biologiya Morya* 32: 111-129.

Kalugina-Gutnik A. A. 1975. Phytobenthos of the Black Sea. Kyiv: Naukova Dumka. 247 p.

Kalugina-Gutnik A. A., Evstigneyeva I. K. 1993. Changes in species composition and quantitative distribution of phytobenthos in Karkinitsky Gulf over the period 1964-1986. *Ekologiya Morya* 43: 98-105.

Kostylev, E. F., Tkachenko, F. P., & Tretiak, I. P. 2010. Establishment of "Zernov's Phyllophora field" marine reserve: protection and restoration of a unique ecosystem. *Ocean & Coastal Management* 53(5-6): 203-208.

Lisovskiy, R., Bratchenko, O, Gavrilova, T., & Goriup, P. *GIS database as the basis for establishment of a Marine Protected Area (MPA). The Small Phyllophora Field in Karkinits'ka Gulf, Black Sea, Ukraine.* 

Milchakova, N. A. 2011. *Marine plants of the Black Sea*. An illustrated field guide. Sevastopol: Digit Print, 144.

Michakova, N. A., Alexandrov, V. V., Mironova, N. V., Ryanbogina, V. G., Shakhmatova, O. A. 2012. *Patterns and causes of long-term changes of the key macrophytobenthos elements in the Ukraine's Black Sea shelf.* Final report on the project "Integrated environmental, hydro-biological and biotechnological research to solve dundamental and applied problems of continous use of the resource potential, restoration and conservation of marine biodiversity and the quality of the marine environment of the Azov-Black Sea region.

Milchakova, N. A., Alexandrov, V. V. 2013. Current *state of macrophytobenthos of the Zernov Phyllophora field (NWBS) in autumn*. Scientific report on biological, biophysical and radiochemical research during the 70<sup>th</sup> cruise of the R/V Prof. Vodyanitsky.

Minicheva, G. G., Kosenko, M. N., Shvets, A. V. 2009. Phytobenthos of the Large and Small Phyllophora Fields as a reflection of the current ecological status of the north-western part of the Black Sea. *Marine Ecological Journal* 8(4): 24-40.

Morozova-Vodyanitskaya N. 1936. Phytobenthos of Karkinisky Bay. *Proceedings of the Sevastopol Biological Station* 5: 219-232.

Pogrebnyak, I. I., Pashkovskaya, N. M. 1966. The bottom vegetation of Yagorlitsky Bay of the Black Sea. Abstracts of scientific conference of the biological and geographical faculty of OSU. *Odessa*.

Pogrebnyak, I. I., Ostrovchuk, P. P. 1973. Phytocenosises of soft soils of north-western part of the Black Sea. *Materials of All-Union symposium on the study of the Black and Mediterranean seas, use and protection of their resources*. 145-147.

Rubinstein I. G. 1990. Biocenological zoning of the Egorlytsky Bay. Manuscript YugNIRO 47.

Rubinstein, I. G. 1991. Report on research work Fisheries Section Feasibility of protection of the Black Sea bays against Pollution ICE and sewage in the area of Krasnoznamyanskoy irrigation systems Kherson region

Tkachenko, F. P., Tretiak, I. P. & Kostilev, E. F. 2009. Macrophytobenthos of the Sernov Phyllophora Field in present conditions (the Black Sea, Ukraine). *International Journal on Algae*. 11(1); 64-72