Report under the Article 17 of the Habitats Directive Period 2007-2012

European Environment Agency *European Topic Centre on Biological Diversity*



Pseudoseriscius cameroni

Annex II, IV Priority No

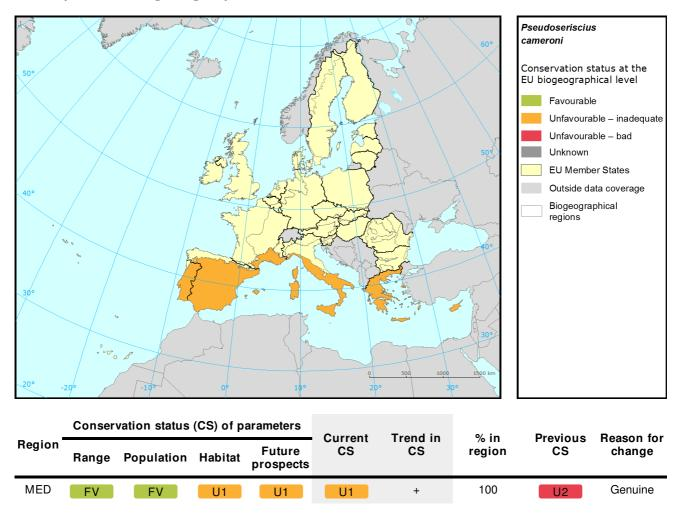
Species group Arthropods **Regions** Mediterranean

The *Pseudoseriscius cameroni* is endemic to the Maltese Islands. This species is strictly associated with coastal sand-dunes.

In the Mediterranean region this species is reported only from Malta. Its conservation status for the region is assessed as unfavourable-inadequate. In the previous reporting round it was unfavourable-bad. Malta reports this change as genuine. From the Mediterranean region Malta reported following main threats and pressures: removal of beach materials, roads, motorways, other outdoor sports and leisure activities, trampling, overuse and reduction or loss of specific habitat features.

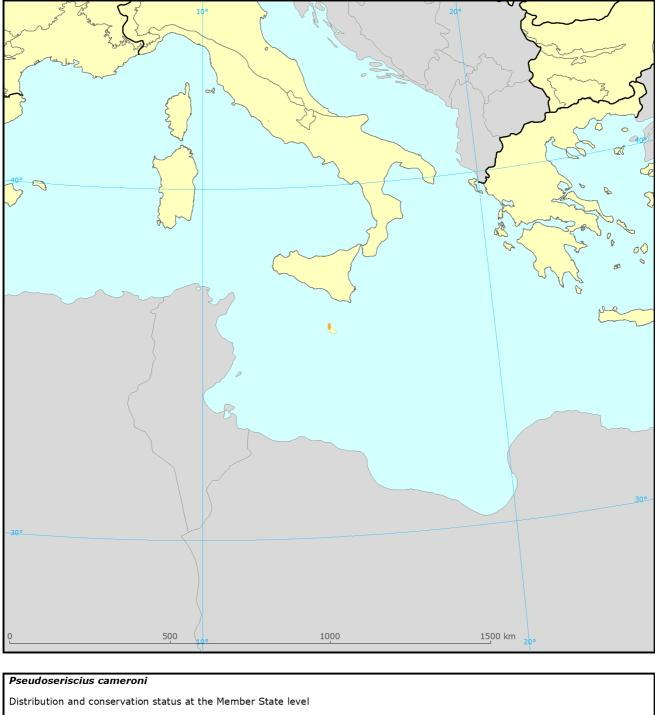
Report under the Article 17 of the Habitats Directive

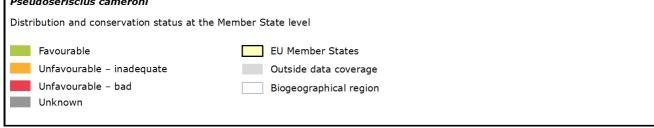
Assessment of conservation status at the European biogeographical level



See the endnote for more informationⁱ

Assessment of conservation status at the Member State level





The map shows both Conservation Status and distribution using a 10 km x 10 km grid. Conservation status is assessed at biogeographical level. Therefore the representation in each grid cell is only illustrative.

Report under the Article 17 of the Habitats Directive

_	Conservation status of parameters				Cumant	Tuend in	9/ in	Previous	Reason
MS Region	Range	Population	Habitat	Future prospects	Current CS	Trend in CS	% in region	CS	for change
MT MED	FV	FV	U1	U1	U1	+	100.0	U2	Genuine

Knowing that not all changes in conservation status between the reporting periods were genuine, Member States were asked to give the reasons for changes in conservation status. Bulgaria and Romania only joined the EU in 2007 and Greece did not report for 2007-12 so no reason is given for change for these countries. Greek data shown above is from 2001-06.

Main pressures and threats reported by Member States

Member States were asked to report the 20 most important threats and pressures using an agreed hierarchical list which can be found on the Article 17 Reference Portal. Pressures are activities which are currently having an impact on the species and threats are activities expected to have an impact in the near future. Pressures and threats were ranked in three classes 'high, medium and low importance'; the tables below only show threats and pressures classed as 'high', for some species there were less than ten threats or pressures reported as highly important.

Ten most frequently reported 'highly important' pressures

Code	Activity	Frequency
C01	Mining and quarrying	20
D01	Roads, railroads and paths	20
G01	Outdoor sports, leisure and recreational activities	20
G05	Other human intrusions and disturbances	20
J03	Other changes to ecosystems	20

Ten most frequently reported 'highly important' threats

Code	Activity	Frequency
C01	Mining and quarrying	20
D01	Roads, railroads and paths	20
G01	Outdoor sports, leisure and recreational activities	20
G05	Other human intrusions and disturbances	20
J03	Other changes to ecosystems	20

Report under the Article 17 of the Habitats Directive

Proportion of population covered by the Natura 2000 network

For species listed in the Annex II of the Directive Member States were asked to report the population size within the Natura 2000 network. The percentage of species population covered by the network was estimated by comparing the population size within the network and the total population size in the biogeographical/marine region.

Percentage of coverage by Natura 2000 sites in biogeographical/marine region

	MED
MT	100

See the endnotes for more information ii

Most frequently reported conservation measures

For species listed in the Annex II of the Directive Member States were asked to report up to 20 conservation measures being implemented for this species using an agreed list which can be found on the Article 17 Reference Portal. Member States were further requested to highlight up to five most important ('highly important') measures; the table below only shows measures classed as 'high', for many species there were less than ten measures reported as highly important.

Ten most frequently reported 'highly important' conservation measures

Code	Measure	Frequency
4.4	Restoring coastal areas	20
6.1	Establish protected areas/sites	20
6.3	Legal protection of habitats and species	20
6.4	Manage landscape features	20
7.1	Regulation/ Management of hunting and taking	20

This information is derived from the Member State national reports submitted to the European Commission under Article 17 of the Habitats Directive in 2013 and covering the period 2007-2012. More detailed information, including the MS reports, is available at: http://bd.eionet.europa.eu/article17/reports2012/species/summary/? group=Arthropods&period=3&subject=Pseudoseriscius+cameroni

Report under the Article 17 of the Habitats Directive

Assessment of conservation status at the European biogeographical level: Current Conservation Status (Current CS) shows the status for the reporting period 2007-2012, Previous Conservation Status (Previous CS) for the reporting period 2000-2006. Reason for change in conservation status between the reporting periods indicates whether the changes in the status were genuine or not genuine. Previous Conservation Status was not assessed for Steppic, Black Sea and Marine Black Sea regions. For these regions the Previous status is therefore considered as 'unknown'. The percentage of the species population occurring within the biogeographical/marine region (% in region) is calculated based on the area of GIS distribution.

ⁱⁱPercentage of coverage by Natura 2000 sites in biogeographical/marine region: In some cases the population size within the Natura 2000 network has been estimated using a different methodology to the estimate of overall population size and this can lead to percentage covers greater than 100%. In such case the value has been given as 100% and highlighted with an asterisk (*). The value 'x' indicates that the Member State has not reported the species population and/or the coverage by Natura 2000. No information is available for Greece. The values are only provided for regions, in which the occurrence of the species has been reported by the Member States.